United States Coast Guard

Marine Transportation Systems Management



George Detweiler U.S. Coast Guard Washington, DC American Association of Port Authorities Harbors and Navigation Committee July 25, 2011





ATLANTIC COAST PORT ACCESS ROUTE STUDY

ACPARS





AUTHORITY - RESPONSIBILITY

- PORTS AND WATERWAYS SAFETY ACT (PWSA) P.L. 95-474; 33 U.S.C. 1223
 - -Congress finds:
 - Navigation, vessel safety, protection of the marine environment are matters of national importance
 - Increased vessel traffic creates substantial hazard to life, property and the marine environment
 - $\cdot Increased$ supervision of vessel and port operations
 - •Advance planning critical in determining proper and adequate protective measures





AUTHORITY - RESPONSIBILITY

• SECRETARY OF HOMELAND SECURITY

- -In order to "provide safe access routes ... to and from ports or other places... United States."
- -"Designate necessary fairways and traffic separation schemes for vessels operating in the territorial sea of the U.S. and in high seas approaches, outside the territorial sea, to such ports or places. Such a designation shall recognize, within the designated area, the paramount right of navigation over all other uses."
- -Delegated to the Coast Guard





REQUIREMENTS

- REQUIRED WHEN WE CONSIDER NECESSITY FOR CREATION OF FAIRWAYS OR TRAFFIC SEPARATION SCHEME(S) (TSS)
- OPTIONAL FOR OTHER ROUTING MEASURES
 - -RECOMMENDED ROUTES
 - -ANCHORAGE/NO ANCHORAGE AREA
 - -AREA TO BE AVOIDED (ATBA)





OBJECTIVES

- DEFINE NEED
- TRAFFIC DENSITY (Present and future)
- FORM/TYPE OF MEASURE(S)
- EXISTING MEASURE(S): STILL NEEDED?
- MANDATORY USE FOR CERTAIN CLASSES OF VESSELS





INITIAL REVIEW

• REVIEW ORIGINAL AND SUBSEQUENT STUDIES

• DETERMINE IF CONDITIONS HAVE CHANGED TO WARRANT THE NEW STUDY





STUDY ITSELF

- IDENTIFY STUDY AREA
- NOTICE OF STUDY IN FED REG
 - -GEOGRAPHIC DESCRIPTION OF AREA
 - -INVITE PUBLIC COMMENT
 - -PRESENT ISSUES AND QUESTIONS
 - -EXPLANATION OF CONTEMPLATED ACTIONS AND IMPACTS
- CONSULTATIONS
 - -VARIOUS FEDERAL AND STATE AGENCIES
 - -MARITIME COMMUNITY
 - · PORT AND HARBOR AUTH/ASSOC
 - · LOCAL CITIZEN GROUPS





STUDY ITSELF (CON'T)

• COLLECT DATA

- -VESSEL TRAFFIC CHARACTERISTICS
- -FISHING (COMMERCIAL/TRIBAL)
- -REC BOATING TRAFFIC
- -DOD ACTIVITIES
- -OCS RESOURCE DEVELOPMENT
- -ENVIRONMENTAL FACTORS
- -DREDGING PROJECTS
- -ECONOMIC IMPACT
- ANALYZE DATA
- RECOMMEND ROUTING MEASURE(S)





STUDY COMPLETE

- NOTICE OF STUDY RESULTS (NOSR) PUBLISHED IN FED REG
- RECOMMENDATIONS:
 - -FEDERAL RULEMAKING REQUIRED
 - -IMO MEASURE REQUIRED
 - -BOTH
 - -NOAA Develop measures / present for charting





FEDERAL RULEMAKING PROCESS / TIMELINE

NOSR PUBLISHEDSTART DATEWORKPLAN60 - 80 DAYSNPRM240 - 275 DAYSFINAL RULE250 DAYSEFFECTIVE DATE30 DAYSTOTAL TIME580 - 635 DAYS





IMO MEASURES

- PARS COMPLETED
 - -IDENTIFIES ROUTING MEASURE(S) REQUIRING IMO ADOPTION
 - -CGHQ (CG-553) DEVELOPS IMO NOTE
 - ·BACKGROUND/JUSTIFICATION FOR MEASURE
 - ·ANNEX(ES) TO BE INCLUDED IN SHIPS' ROUTEING GUIDE
 - \cdot CHARTLET(S)





TIMELINE

ODD	APRIL 2011	PROPOSALS (ODD) DUE IN NAV SUBCOMMITTEE
YEAR	JULY 2011	NAV APPROVES PROPOSAL
	NOV 2011	ASSEMBLY MEETS – NO MSC MEETING
	APRIL - MAY 2012	MSC ADOPTS PROPOSAL
	DEC 2012	PROPOSALS (ODD) IMPLEMENTED

EVENAPRIL 2012PROPOSALS (EVEN) DUE IN NAV SUBCOMMITTEEYEARJULY 2012NAV APPROVES PROPOSALNOV 2012MSC ADOPTS PROPOSALJULY 2013PROPOSALS (EVEN) IMPLEMENTED

ODDAPRIL 2013PROPOSALS (ODD) DUE IN NAV SUBCOMMITTEEYEARJULY 2013NAV APPROVES PROPOSALNOV 2013ASSEMBLY MEETS – NO MSC MEETINGAPRIL - MAY 2014MSC ADOPTS PROPOSALDEC 2014PROPOSALS (ODD) IMPLEMENTED





WHY? MULTIPLE/COMPETING USES






















RENEWABLE ENERGY

- Wind Farm
- Hydrokinetic
 - -Currents
 - -Waves
 - -Tides
 - -Thermal Energy Conversion
 - -Streaming/Free-flowing
 - \cdot Rivers, lakes, streams
- Other -Solar











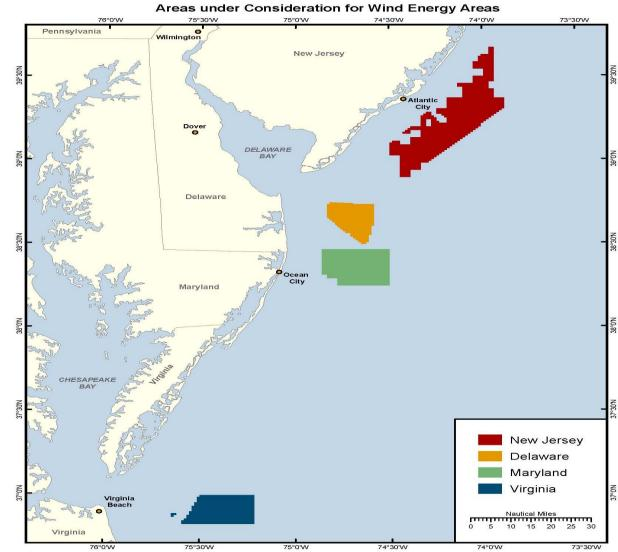


WIND ENERGY AREAS

NEW JERSEY DELAWARE MARYLAND VIRGINIA

MASSACHUSETTS RHODE ISLAND N. CAROLINA FLORIDA

WEST COAST







SPECIFICS

- LARGEST EVER DONE
- ANNOUNCED IN FEDERAL REGISTER MAY 11, 2011
- COMMENT PERIOD CLOSES AUG 9, 2011
- PUBLIC OUTREACH
- PUBLIC MEETINGS CONTEMPLATED
- NOSR PUBLISHED CONSIDER ANOTHER ROUND OF COMMENTS





HOW TO GET INVOLVED


- Technology/industry moving quickly
- Potential for many projects
- Federal Register announcements
- Submit comments
 - -Project Docket
 - -USCG (ACPARS docket or directly)
 - -Safety committees





QUESTIONS

Marine Transportation Systems Management



Providing navigation safety information for America's waterways

George Detweiler

<u>George.H.Detweiler@uscg.mil</u> 202-372-1566 (office) 202-372-1991 (fax) COMMANDANT (CG-5533) ATTN: NAVIGATION STANDARDS DIVISION US COAST GUARD 2100 2ND ST SW STOP 7580 WASHINGTON, DC 20593-7580



