Understanding and Working with the Players

Roles in an Emergency Situation Tuesday, February 26, 2008 "It is coordinate-and-cajole more than command-and-control," Eckels said. "But we are all working together on a plan, we are all following that plan."


Hurricane Rita Track



Wikimedia Commons: Created using <u>User:jdorje/Tracks</u>. The <u>background image</u> is from <u>NASA</u>. Tracking data from the <u>National Hurricane Center</u>.

What happened?

- Estimated 1 to 1.5 million people attempted to evacuate the city
- Transportation network was overwhelmed and broken down to "parking lot" status
- Some people spent more than 24 hours on the evacuation routes
- Fatal accidents, abandoned cars, and other safety issues



The Problem

| | Number of Lanes |
|--------|-----------------|
| US 59 | 2 |
| US 290 | 1 |
| I-45 | 2 |
| I-10 | 2 |
| Total | 7 |



Source: William E. King

Fact Finding Meetings

- Towing Industry
 Coordination (1/12/06)
- ISD Coordination (1/18/06)
- Fueling (1/24/06)
- Aerial Surveillance Assets (1/26/06)
- Upland Flood Risk (2/1/06)
- TXDPS/TTI/TXDOT (2/9/06)
- METRO and Private Bus Companies (2/15/06)

- Communication (2/22/06)
- Media Interface (2/28/06)
- Hospitals (3/1/06)
- Ship Channel Industry Coordination (3/3/06)
- Nursing Homes (3/15/06)
- Receiver Counties (3/24/06)
- Home Health Care (3/28/06)

Critical Issues

- Traffic Management Plan
- Command and Control
- Evacuating People with Special Needs
- Moving Fuel
- Public Education

Current Activities

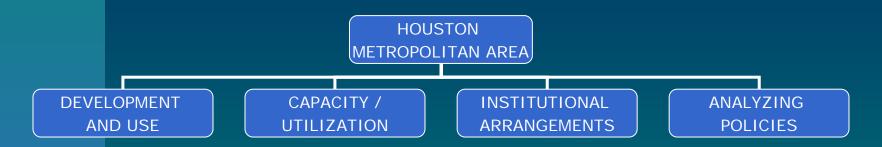
Region

- Recommendations Report
- Evacuation Modeling
- Hurricane/Severe Storm Center
- Public Outreach Plan
- Identifying Those Needing Assistance
- Securing Transportation
- Traffic Management Plan

State

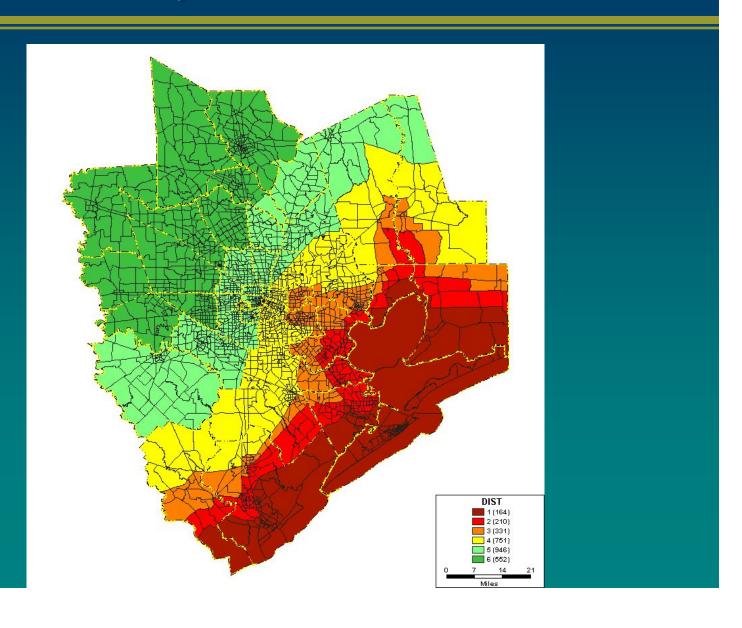
- Contraflow Plans
- Relief Centers
- Sheltering Plan
- Towing
- Fueling
- **311**

Objectives of the Evacuation Model

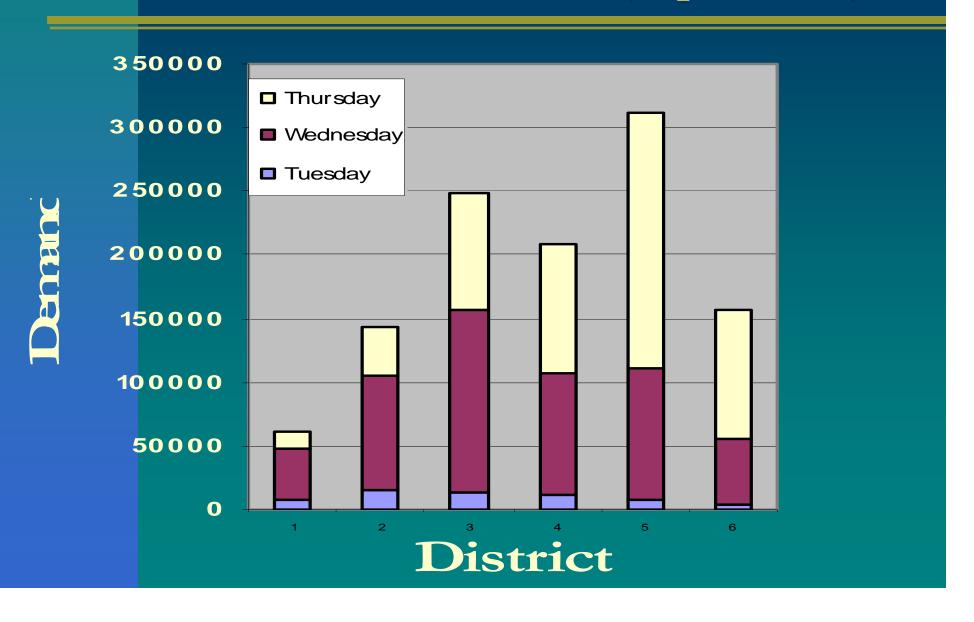


- Defining evacuation planning
- Defining Traffic Management Plan
- To test various evacuation scenarios
- To examine the tool for long term strategies to increase capacity or reduce vehicular demand
- Estimate traffic volumes and delays

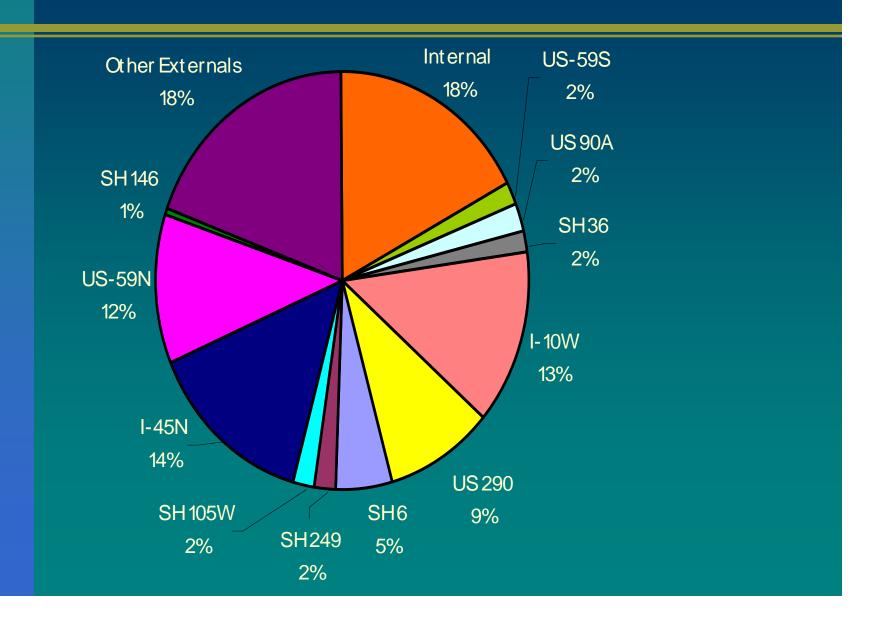
Evacuation Analysis



Rita Evacuation Demands (Sept 20-22)



Evacuation Route and Destination



For More Info

Patricia Waskowiak
Transportation Planning
Program Manager
713.993.2478
Pat.Waskowiak@H-GAC.com