

# MARINE TRANSPORTATION & LNG

Friday, June 28, 2013





### **Vision Statement**

To be the preferred port for specialized cargo and provide the maximum possible economic and social benefits to our community and industries served.

### **Mission Statement**

To operate as a self-supporting Port that enforces the principles of sound public stewardship maximizing the potential of maritime-related commerce and regional economic benefit.



### **Port Governance**



- Created in 1937by Act ofLegislature
- ✓ Special District H&N Code
- Board of Elected Commissioners
- Population 200,000 Oxnard
- ✓ Population 22,500 – Port Hueneme





- ✓ Main Channel Depth-35 FT
- √ 120 Acre Terminal
- ✓ 24 Acre Terminal (Joint Use)
- ✓ 130 Acre Navy Outlease Property
- 235 AcresBackland (private& public)
- ✓ 6 Deep Draft Berths - 4,250 LF
- ✓ 1 Shallow Draft -320 LF
- RefrigeratedStorage 256,000sq.ft



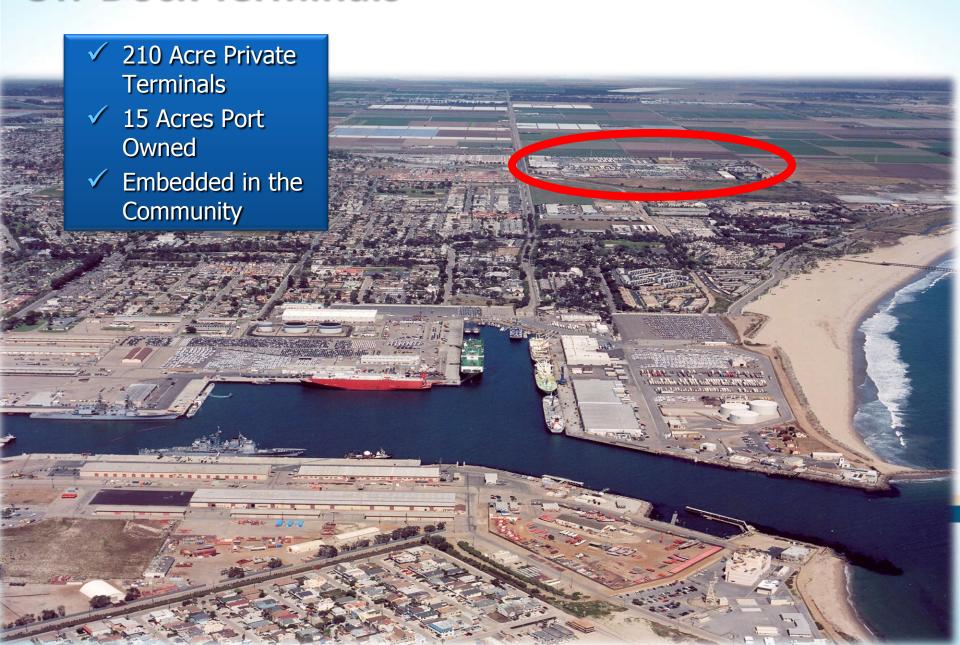


## Intermodal Port – Road and Rail Corridors

## CONNECTING TO ALL NORTH AMERICAN MARKETS BY RAIL AND ROAD



## **Off-Dock Terminals**



### Our Customers Make Us Thrive

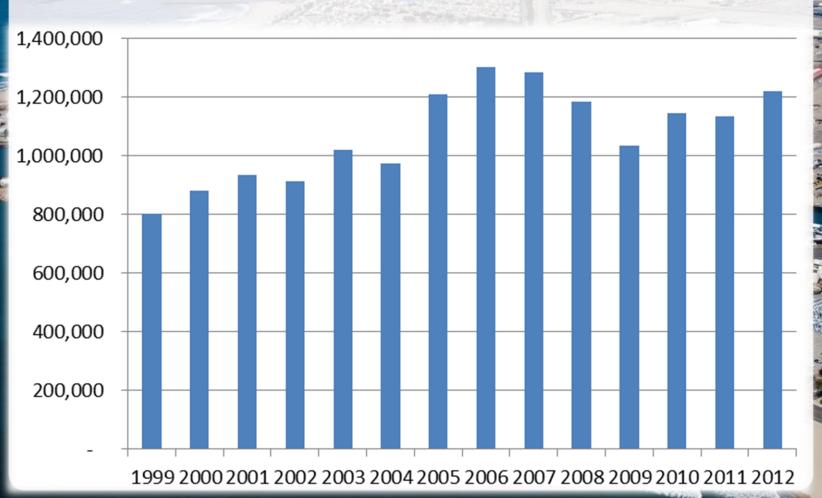




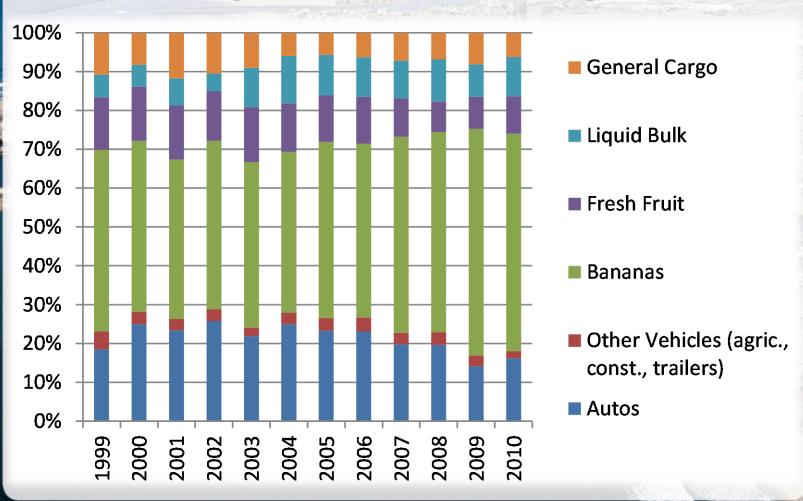
**BMW CERES** CHIQUITA **DCOR** DELMONTE **GAPS** NYK PXP NRC WWL YARA **MSRC** PAC-RO **EXXON IRWIN VENECO** SSA MARINE CI LOGISTICS PORTS AMERICA TRACTIDE MARINE PORT HUENEME ICE **OST TRUCK & CRANE** OXNARD UNLOADING **T&T TRUCK & CRANE BRUSCO TUG & BARGE** PORT HUENEME PILOTS



## **Historical Cargo Throughput**



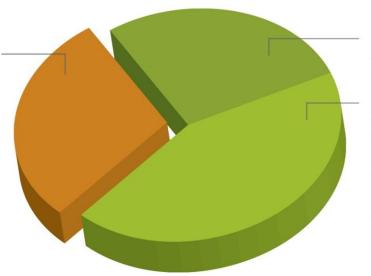
## Share of Tonnage by Specific Commodity



## **Economic Activity**

## \$7 Billion in Goods Movement \$1 Billion in Economic Activity

Re-Spending & Local Consumption Total \$297.5 Million



Direct Business Revenue (The Port's direct activity) \$281.2 Million

Related Business Output (Supermarkets, Auto Dealers, etc.) \$442.6 Million

Related to Maritime
Activity from the Port
Total \$723 Million





### **Job Creation**

### Total Jobs Related to Port Activity = 9,448

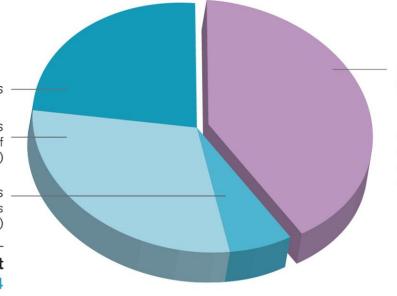
Direct - 2,277 Jobs

Induced - 2,727 Jobs (Jobs supported by local purchases of those directly employed by the Port)

**Indirect** - 620 Jobs (Local jobs supported by purchases for equipment, office supplies, etc.)

Direct, Induced and Indirect Total 5,624

Direct, Induced and Indirect jobs would be very much at risk without the Port.



#### Influenced & Related Jobs

Total 3,824

(Jobs at places such as auto dealerships, markets that are specifically related to port cargo, but not necessarily at risk without the Port. These jobs and companies would feel adverse economic impact without the Port.)







## \$63.7M in State & Local Taxes from Maritime Activity

State and Local Taxes
Generated by Shippers/Consignees
\$12.9 Million

State \$30.9 Million

County and Municipalities \$19.9 Million



### **California Emission Reduction Mandate**

### Nox & Particulate Reductions

60% 2014

70% 2017







### **LNG Offers a Global Solution**

### Comply with all New Regulations

✓ NOx: 85-90%

✓ SOx: 100% - Soot / Particles: 100%

✓ CO2: 25-30%

### Proven Technology

√ 30 LNG Fuelled Vessels in Operation



### **US Maritime Administration - AMH**

December 19, 2007 Energy Policy Act Calls for SSS Program US Maritime Administration America Marine Highway Program

US Maritime Administration Partners with the Department of Defense

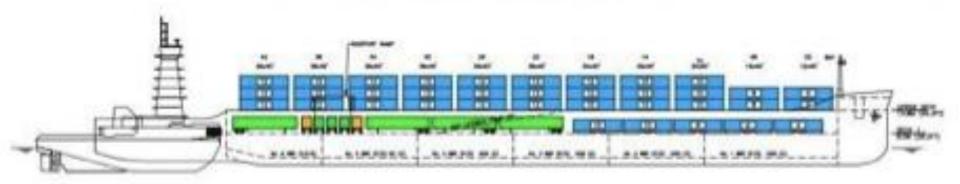
DOT STUDY 2011

Markets and Vessel Design


14 ConfigurationsDual Use Concepts

Run on clean fuels (LNG, CNG)

#### 11 - ATB RoCon 14kt



### **The Disconnect – Port Readiness**









## **Port Survey**

Question 1: Many of the concept vessels to support American Marine Highway trade are being designed to run on alternative fuels, including LNG. Does your port have plans to explore the installation of LNG marine fueling stations to support LNG vessel configurations?

Question 2: If yes, what would you expect a timeline to look like for installing the infrastructure (public hearings, permitting, construction, etc.)?

- ✓ Port of Hueneme
- Baltimore
- Canaveral
- ✓ Corpus Christi
- Detroit
- Everett
- ✓ Freeport
- ✓ Georgia
- ✓ Humboldt Bay
- ✓ Los Angeles
- ✓ Miami
- Mobile
- ✓ New Bedford
- ✓ New York/New Jersey
- Oakland
- Plaquemines
- Portland





## **Port Survey**

Question 3: For the purpose of potential federal grant awards to facilitate short sea shipping, planning may become part of the application requirements. Does your port have a master plan and is it approved by your state?

Question 4: Preliminary assessments indicate ship-to-ship handling is more expensive than rail-to-ship or truck-to-ship moves. From a port perspective, do you have a sense if this is true and if so, why is it more costly?

- ✓ Port of Hueneme
- Baltimore
- Canaveral
- Corpus Christi
- Detroit
- ✓ Everett
- Freeport
- ✓ Georgia
- ✓ Humboldt Bay
- ✓ Los Angeles
- ✓ Miami
- ✓ Mobile
- ✓ New Bedford
- ✓ New York/New Jersey
- Oakland
- ✓ Plaquemines
- Portland



### **PORT Survey**

Respondents

West Coast: 8
East Coast: 8

Gulf: 8 Unknown: I

Many of the concept vessels to support American Marine Highway trade are being designed to run on alternative fuels, including LNG. Does your port have plans to explore the installation of LNG marine fueling stations to support LNG vessel configurations?

YES 2%

NO

98%

If yes, what would you expect a timeline to look like for installing the infrastructure (public hearings, permitting, construction, etc.)

3-5 YRS. 2%

1-2 YRS. 1%

N/A

**97**%

For the purpose of potential federal grant awards to facilitate short sea shipping, planning may become part of the application requirements. Does your port have a master plan and is it approved by your state?

YES 20%

NO 5%

N/A

Preliminary assessments indicate ship-to-ship handling is more expensive than rail-to-ship or truck-to-ship moves. From a port perspective, do you have a sense if this is true and if so, why is it more costly?

YES 20%

NO **5**%

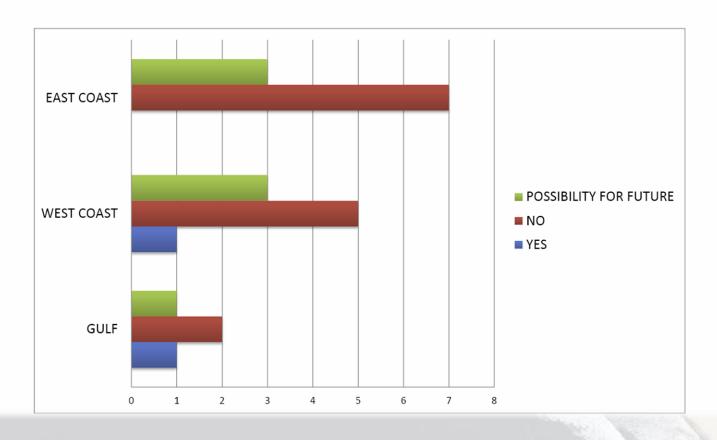
N/A

75%



Many of the concept vessels to support American Marine Highway trade are being designed to run on alternative fuels, including LNG. Does your port have plans to explore the installation of LNG marine fueling stations to support LNG vessel configurations?

YES 2%



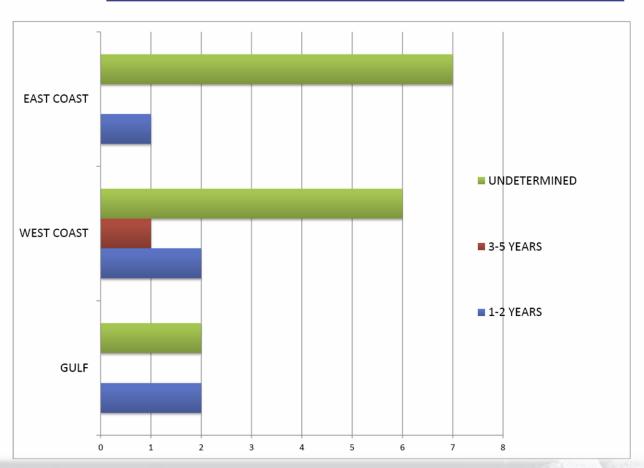
2

If yes, what would you expect a timeline to look like for installing the infrastructure (public hearings, permitting, construction, etc.)

3-5 YRS. 2%

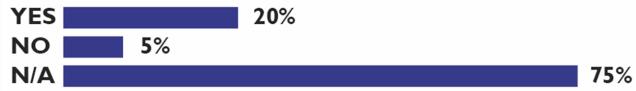
I-2 YRS. 🔲 1%

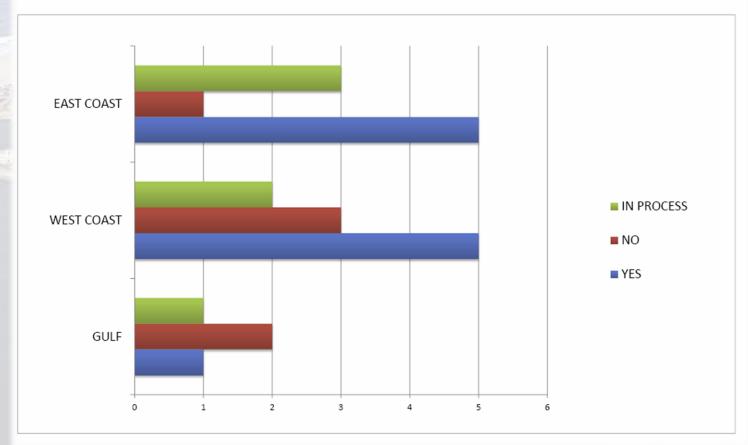
N/A





For the purpose of potential federal grant awards to facilitate short sea shipping, planning may become part of the application requirements. Does your port have a master plan and is it approved by your state?

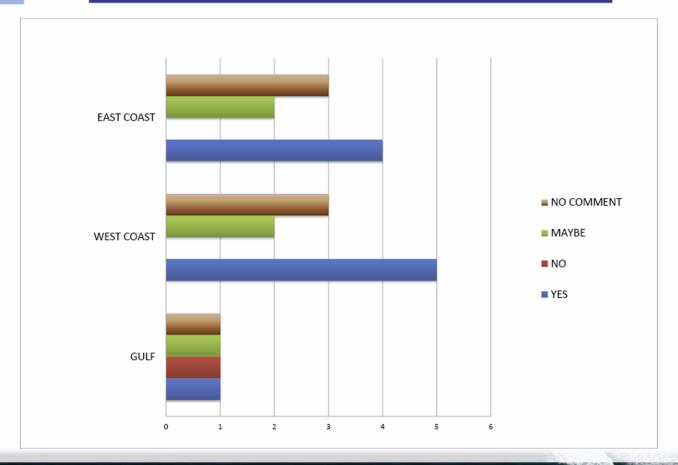




4

Preliminary assessments indicate ship-to-ship handling is more expensive than rail-to-ship or truck-to-ship moves. From a port perspective, do you have a sense if this is true and if so, why is it more costly?

YES 20% NO 5%





## **Efforts Are Being Made**

"Harmonization of the approach of ports towards developing rules and regulations regarding LNG as fuel and creating LNG awareness – Key to Success"

- ✓ CAPA LNG Task Force
- ✓ IAPH LNG Work Group



## Need More Interactive Forum: Industry/Ports/Industry Groups

- ✓ Port Support for LNG Fueling Infrastructure
- Community Education
- ✓ Safety
- ✓ LNG Pricing
- ✓ Public Policy: MAP21 and National Freight Plan
- ✓ Financing
  - Public-Private Ventures
  - Foreign Investment
  - TIGER

