

NAVIGATION UPDATES



Improving Products and Services for the Nation's Informational Infrastructure

Kyle Ward Navigation Manager, Office of Coast Survey

February, 2016

M/V Athos I



2004, Delaware River



New Charts

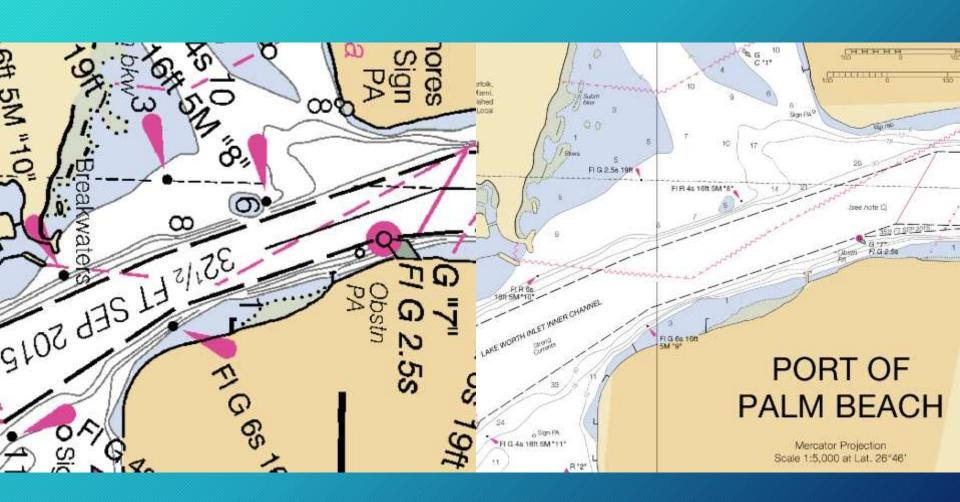


Palm Beach, FL 11459



Chart Scale Comparison

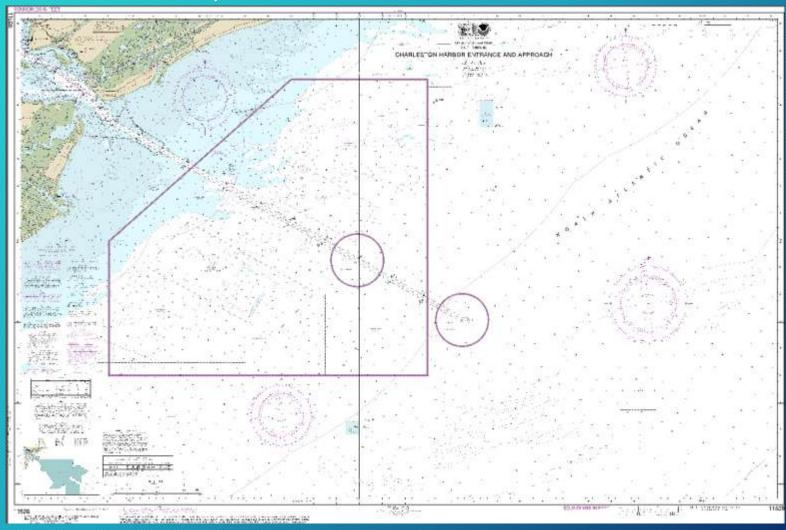




New Charts



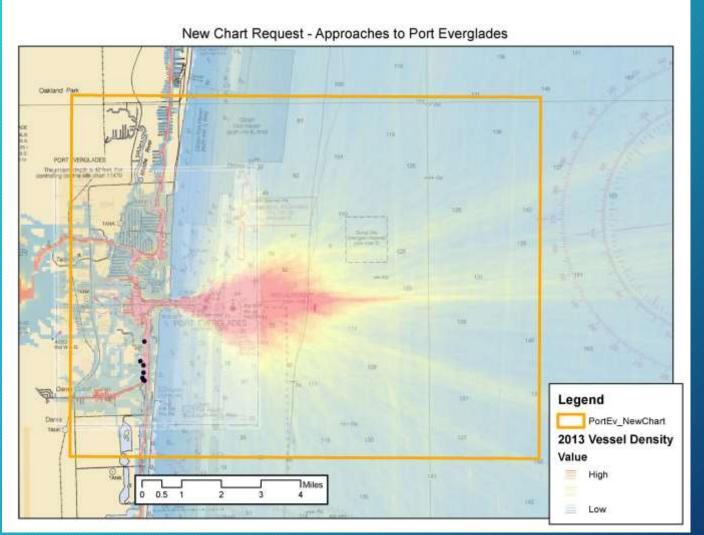
Charleston, SC



New Chart Requests



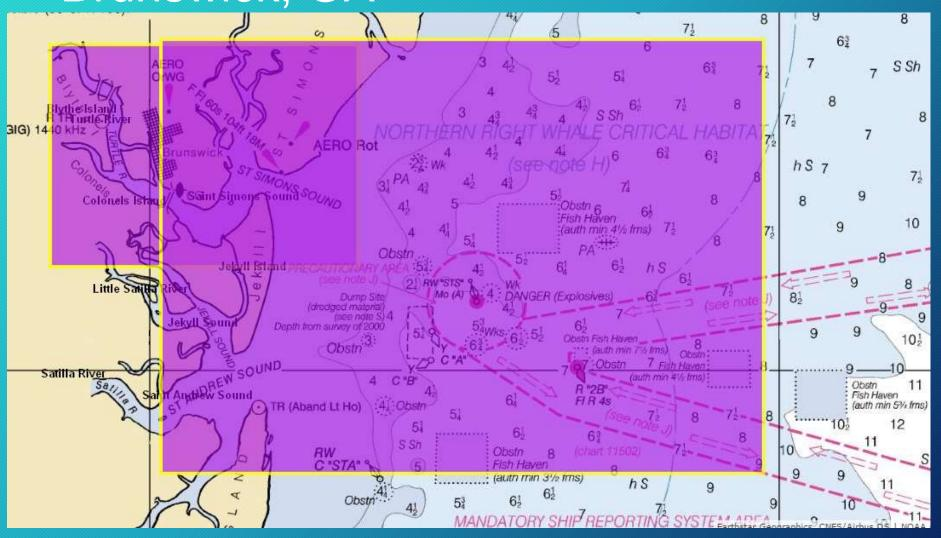
Port Everglades, FL



New Chart Requests



Brunswick, GA



Surveying





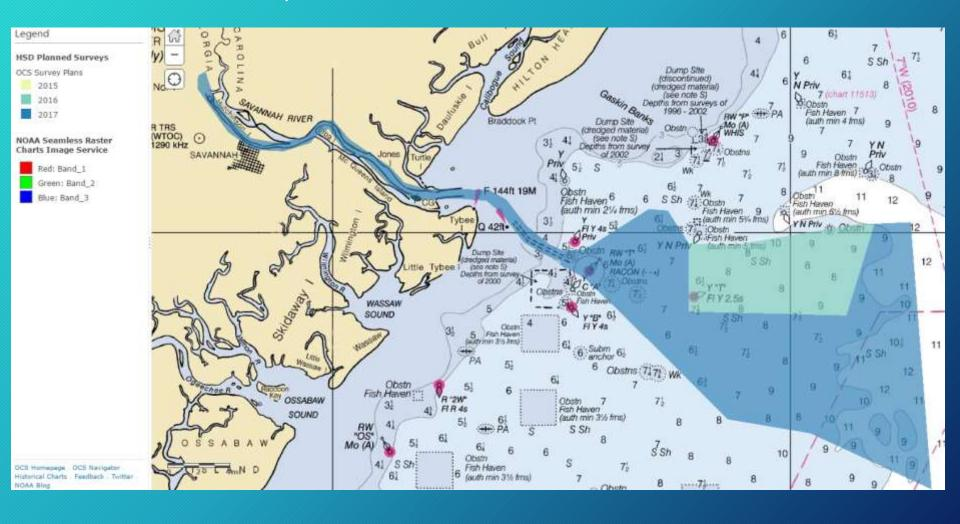
Data Acquisition

R/V Bay Hydro II surveying Norfolk after Hurricane Irene

Planned Surveys



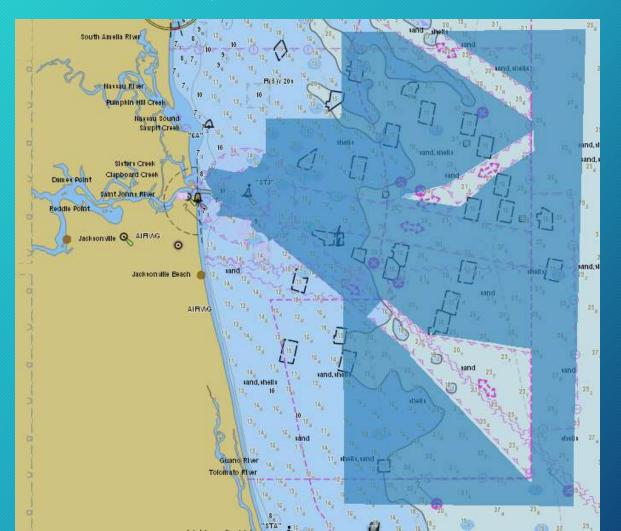
Savannah, GA



Planned Surveys



Jacksonville, FL





Port Canaveral, FL

Locality: Port Canavaral

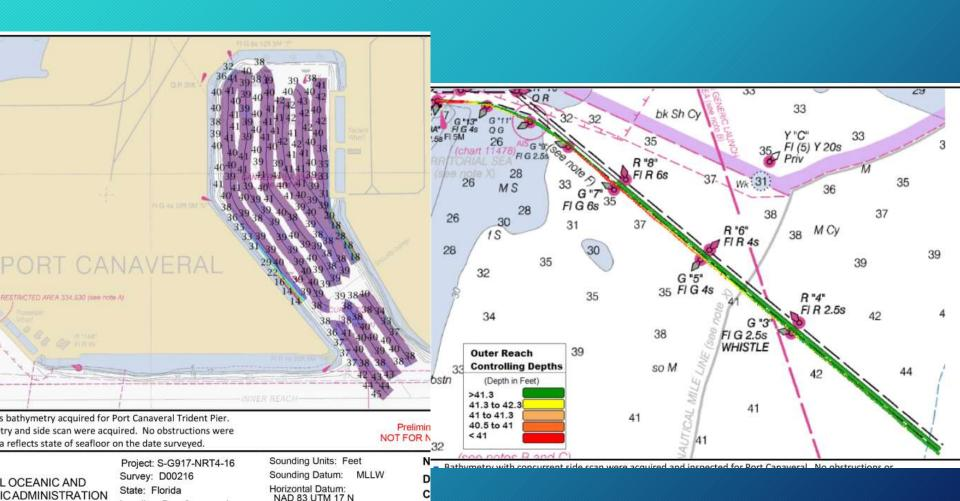
Survey Scale: 1:10 000

Sublocality: Port Canaveral

Chart Number: 11478 1

Chart Edition: 25

OCEAN SERVICE





Survey Platforms



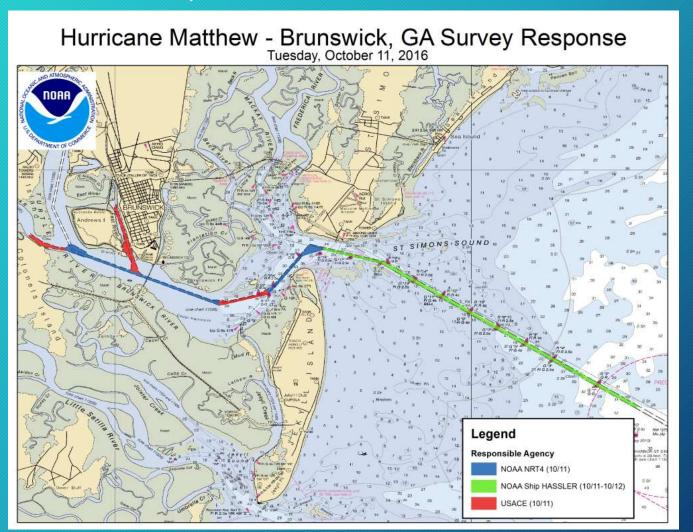
Ferdinand Hassler



2 Navigation Response Teams



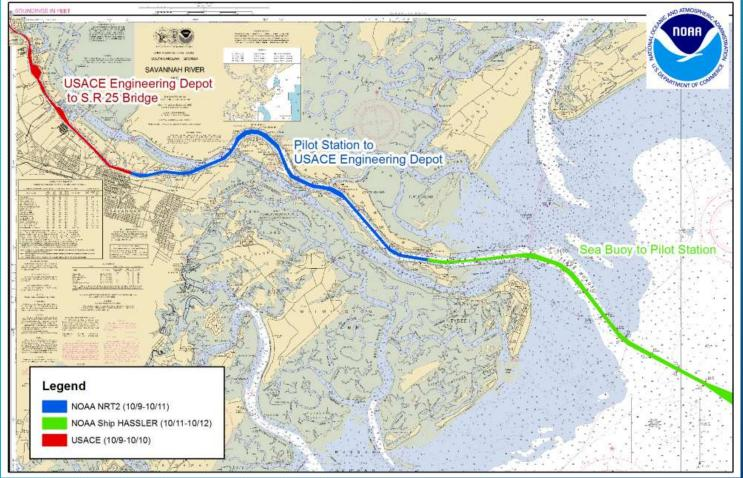
Brunswick, GA





Savannah, GA

Hurricane Matthew - Savannah, GA Survey Response Tuesday, October 11, 2016





Charleston, SC

